Standard Operating Procedure

for

GIS Implementation in Mahatma Gandhi NREGA

Contents

- 1. <u>Executive Summary</u>
- 2. <u>Scope of Work</u>
- 3. <u>Audience & Stakeholders</u>
- 4. <u>Strategy</u>
 - 4.1. <u>GIS Solution Phases</u>
 - 4.2. <u>Roles and Responsibilities</u>
 - 4.3. <u>NRSC, ISRO</u>
 - 4.4. <u>Ministry of Rural Development</u>
 - 4.5. <u>NIC- DoRD</u>
 - 4.6. <u>C-GARD NIRD</u>
- 5. <u>Roll out</u>
 - 5.1. Roll out phases for software development
 - 5.2. <u>Phase-I</u>
 - 5.3. Data Flow Diagram
 - 5.4. <u>Phase-II</u>
 - 5.5. <u>Phase-III</u>
 - 5.6. <u>Scheduling</u>
 - 5.7. Rollout Waves for GIS implementation
 - 5.8. Roll out stages of training and capacity building
 - 5.9. <u>Training Calendar</u>
 - 5.10. <u>Training Modules</u>
- 6. <u>Organisation & Team</u>
 - 6.1. <u>Central Level</u>
 - 6.2. <u>State Level</u>
- 7. <u>Mobile Hardware</u>
 - 7.1. <u>SOP for Mobile Device</u>
- 8. <u>Acronyms & Definitions</u>

Standard Operating Procedure for GIS Implementation in Mahatma Gandhi NREGA

Executive Summary

Mahatma Gandhi National Rural Employment Guarantee Act (MGNREGA) aims at livelihood security of people in rural areas by guaranteeing hundred days of wage-employment in a financial year to a rural household whose adult members volunteer to do unskilled labour work. The Mahatma Gandhi NREGA sponsors various schemes for helping rural people below the poverty-line for creation of wage employment and productive assets. As per the information available with NREGASoft, around 30 lakh assets are created annually during a financial year under Mahatma Gandhi NREGA. Ministry of Rural Development proposes to use GIS solutions to visualize, analyze and explore such asset related data and also manage them more effectively along with better understanding of their impact/ outcome.

Government agencies like Department of Land Revenue, PMKSY etc. have taken advantage of information technology and widely used it to store and maintain asset information.

Remote Sensing (RS) and Geographical information system (GIS) can be effectively used to collect, store and analyze Mahatma Gandhi NREGA assets (Watershed locations, Farm ponds, percolation tanks, check dams, road layer, Irrigation Channels etc). With the use of GIS in the area of asset management, it is possible to visualize and understand the geographical context of an asset and improve the efficiency of asset management. Spatial location is a major common aspect of all the asset data and GIS can map all the assets along with information for visualization and proper decision making.

The Mahatma Gandhi NREGA GIS Solution intends to provide a single and integrated view of asset information system pan rural India. GIS enabled portal (e-Governance) will act as a gateway to facilitate and coordinate the exchange and sharing of geospatial data between stakeholders from various jurisdictional levels in the spatial data community. This will facilitate to search, locate and publish geospatial data wherein end users can access, share and publish (with appropriate log-in authenticity) in response to the needs of diverse user groups. The GIS enabled portal will maintain, process, store, distribute and improve the utilization of geospatial data for planners, decision makers and public.

Scope of Work

An interactive web GIS-based management System will maintain entire information of MGNREGA assets. The system will allow users to create new data, update existing data related to assets, generate queries, spatial query such as buffer, reports, maps, etc. This will help the Department in possessing a valuable digital database (both spatial and non-spatial) for the entire country. Properly defined customized queries will also be made available for day-to-day planning and management of the MGNREGA assets.

The broad scope of work for Mahatma Gandhi NREGA Geographical information system is

• **Geo-referencing of satellite images and scanned images** (assigning real world coordinates)

- **GIS Mapping** Creation of Digital data (Assets) for pan rural India for specified works as specified in schedule I of MGNREGA Act.
- Design and Development of **Centralized GIS Data Model** (Spatial and Non-Spatial Layers) to store spatial and attribute information.
- Facilitate periodic capturing / updation / maintenance of existing asset information using **Mobile GIS platform**
- Geotagging of images and integrating with respective assets
- Publishing of the asset information using Web Mapping Service (WMS) for Citizens to visualize and give feedback in a crowdsourcing architecture.

Audience & Stakeholders

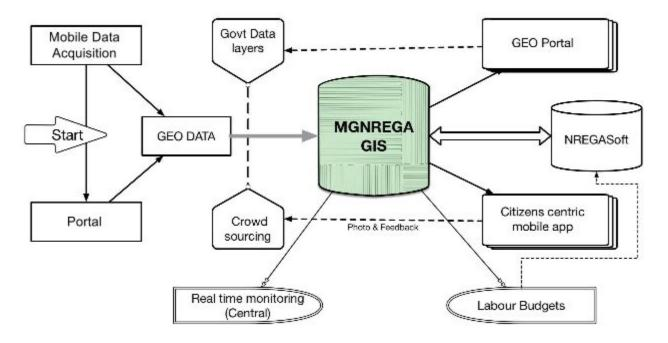
- 1. **Mahatma Gandhi NREGA workers:** They will be able to get information about work availability in the near locations, work site location information, real time transparent attendance, and payment information.
- 2. **Citizens:** By enabling Geo Portal for MGNREGA assets, the solution will generate demands, suggestions, critiques and data for both citizen and agency involved. This will enhance concurrent social audit by citizen and facilitate feed back information on work, quality validation, etc. to the DPC/ State Government who are implementing the program.
- 3. Central Government/ State Government/ PRIs/ Other PIAs/ District Programme Coordinators/ Programme Officers: Incorporation of geo-fencing of assets will allow setting up of triggers for these set of stakeholders. When the Government Officer with appropriate GPS enabled simple device enters (or exits) the boundaries defined by the MGNREGA asset, a text message or email alert is sent. All stakeholders can see the geographical location of assets on a map in the web management system. The Geo-NOC will enable audit and easy management assets.

With an integrated real time Geospatial database of the rural assets a composite map of the village can be seen with data from Census, Land Records, IWMP, Schools and all other Ministries. This will help in integrated planning for works (labour budgets), optimised convergence plans and facilitate effective monitoring of implementation of works and creation of assets.

Strategy

There are two dependencies for the implementation of the GIS Project. Software and State Rollout. Software are demarcated as Phases and Rollout is demarcated as Waves. Both Phases and Waves are independent tracks.

GIS Solution Phases



Roles and Responsibilities

NRSC, ISRO

- 1. An exclusive Bhuvan–MGNREGA Geo-portal for DoRD will be developed and deployed, with geotagged assets data and report generating tools.
- 2. A customized Android Mobile App for geo-tagging of completed assets will be developed and provided for field level usage.
- 3. Standard Operating Procedure (SOP) will be provided by Bhuvan, in consultation with NIC-DoRD and DoRD for Moderation/ Validation of Geotagged content on the Bhuvan platform
- 4. Work towards realization of an operational interface for exchange of data / services with NIC-DoRD with regard to the MGNREGA and 14th Finance Commission requirements.
- 5. Preparation of User Manuals and imparting training for TOT participants.

Ministry of Rural Development

- 1. DoRD will provide specific requirements of the project to realise Bhuvan-MGNREGA Geo-portal
- 2. Facilitate the integration of NREGASoft data with Bhuvan geoportal, including sustained flow to Bhuvan
- 3. Coordination with State Agencies for required Data Flow including moderation and capacity building
- 4. Resolve issues with regard to Data Quality, with stakeholders, from time to time.
- 5. Jointly review/ monitor the implementation/ roll out of GIS under MGNREGA with NRSC.

NIC- DoRD

DORD is the nodal organization / focal point for interaction with NIC for the following activities:

- 1. Provide initial data dump of all work-ids and corresponding names
- 2. Ensure Data Push from NREGASoft to Bhuvan-MGNREGA on a regular basis, as required by the project

- 3. Enable smooth data services between NIC-DoRD and Bhuvan including data logging for completeness and trigger for incomplete transaction
- 4. Provide necessary requirements for formulation of Mobile App, as required by MORD
- 5. Provide services of the Administrative units (state, district, block, panchayat, village) year-wise, for mapping the assets
- 6. Provide service covering location codes including Unicode representation of local place names
- 7. Provide list of Work Categories, Sub Categories, Work Type and Asset Details
- 8. Provide asset IDs in NREGASoft for all completed assets.
- 9. Share the user database comprising of role (spatial enumerator or moderator), credentials, user ID, area of responsibility, mobile number, IMEI number of device, for mapping the assets,
- 10. Share the domain and subdomain relations

C-GARD NIRD

- A. C-GARD, NIRD will provide short term and long term opportunities in skills development in the form of regular Academic Programmes, seminars, workshops and open house presentations and Exhibitions for GIS implementation of Mahatma Gandhi NREGA.
- B. C-GARD, NIRD will also undertake user interaction and stakeholders symposia at regular (annual / biannual) intervals for promotion of openness and transparency in implementation and operations.
- C. Training and capacity building upto GRS, Technical Assistant and PO level through SIRDs and Development of Citizen Centric Mobile Application to be integrated with the GIS solution of MGNREGA. NRSC will provide easy to and fro data exchange for implementation of CAMA.
- D. The C-GARD will setup the PMU for GIS implementation, initially for two years. This PMU will be manned by sufficient number of consultants and executives. The C-GARd will also setup the help desk.

Roll out

There are three simultaneous streams of roll outs viz.

- 1. Roll out phases for software development
- 2. Roll out waves for GIS implementation
- 3. Roll out stages for training and capacity building

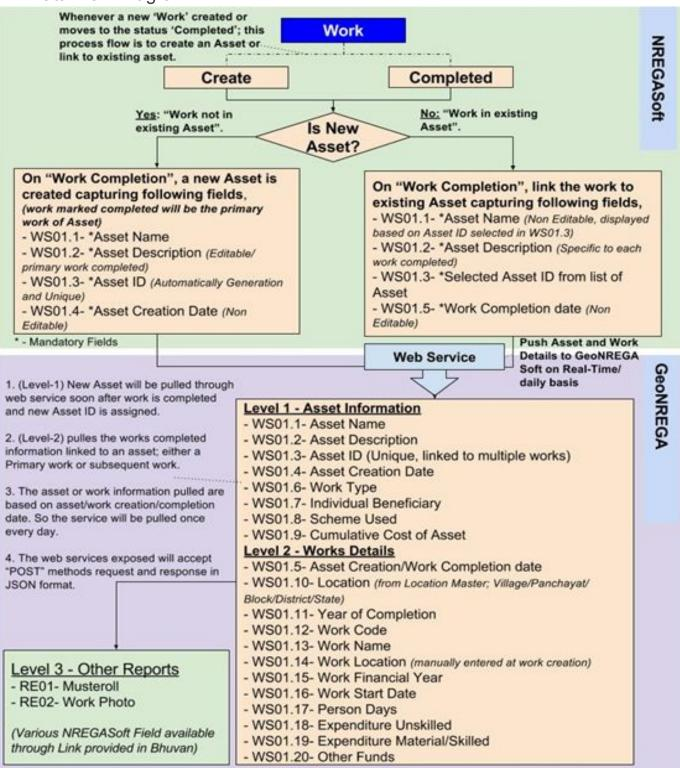
Roll out phases for software development

Phase-I

Mobile based Geo-tagging of approximately 30 lakhs assets, annually, along with photographs, created under Mahatma Gandhi NREGA w.e.f 1st April 2016.

- 1. Information on Assets that are identified as completed by the respective State authority, will be pushed to Bhuvan platform along with work details from the NREGASoft on regular basis as part of operational mechanism.
- 2. Through Bhuvan Mobile Platform, completed assets will be Geo-tagged along with photograph by Gram Rozgar Sahayak/ Technical Assistant/ Junior Engineer.
- 3. After moderation/ validation by Programme Officer at the Block level, the assets will be displayed on Bhuvan Web Platform in public domain. Towards this a moderation interface will be provided on Bhuvan Platform for respective level of functionaries.

Data Flow Diagram



Phase-II

- **Citizen centric Mobile Application** for crowd-sourcing of information to create visibility and feedback mechanism to strengthen social audit mechanism.
- This phase will expand the GIS Application with comprehensive Geoprocessing of MGNREGA works by **covering all stages of MGNREGA** from initiation of work, muster roll, measurement of work to closure of work for better monitoring of MGNREGA functionaries performance and creation of assets, better tracking and better reporting of location-specific events through time and location stamping to improve the bottom line. This will integrate textual and spatial records and help in easy verifications of contours and boundaries of MGNREGA asset to perform various Spatial correlation and MIS functions.

Phase-III

- Publish e-Government Interoperability Frameworks to create single window-access to spatial / non spatial data for full integration of geospatial data with various existing databases of Government.
 - Creation of Common Asset Register at Panchayat level consisting of assets from all Ministries
- Integration of GIS Asset data with Decision Support System for **integrated National Resource Planning** at District level.

Sn o	Title	Start	End
1	Signing of MoU between MoRD and NRSC	24/06/16	24/06/16
2	Phase I	27/06/16	26/07/16
3	Web Services	27/06/16	15/07/16
4	Daily Handshake establishment from NIC to	27/06/16	11/07/16

Scheduling

	NRSC		
5	Development of web services	27/06/16	14/07/16
6	Finalisation of Web Services	15/07/16	15/07/16
7	Development of Mobile App	27/06/16	21/07/16
8	Beta version development	27/06/16	04/07/16
9	Display of Mobile App to MoRD	05/07/16	05/07/16
10	Final Version	06/07/16	21/07/16
11	Development of Web Portal	27/06/16	21/07/16
12	Alpha version	27/06/16	14/07/16
13	Display of Portal to MoRD by NRSC	14/07/16	14/07/16
14	Final Version of Portal	15/07/16	21/07/16
15	Development of User Manual	27/06/16	25/07/16
16	Submission of draft Manual	27/06/16	21/07/16
17	Finalisation of Manual	22/07/16	22/07/16
18	Printing of Manual	25/07/16	25/07/16
19	Release of Mobile App, Web Portal and User Manual	26/07/16	26/07/16
20	Wave I	27/06/16	30/09/16
21	Submission of Implementation SOP	27/06/16	27/06/16
22	Approval of SOP	28/06/16	28/06/16
23	Submission of file for financial concurrence for training and PMU	29/06/16	04/07/16
24	Concurrence of Finance for training and pmu	05/07/16	08/07/16
25	Selection of Waves Districts	29/06/16	08/07/16

26	Issue of letter from MoRD	29/06/16	29/06/16
27	Nomination of GPD, Wave II Districts and training calendar by States	30/06/16	08/07/16
28	STAGE 1 National workshop of GIS	27/06/16	26/07/16
29	Finance Proposal for the workshop submission	27/06/16	04/07/16
30	Finance Approval	05/07/16	08/07/16
31	Invitation for the GIS Conference to States	27/06/16	04/07/16
32	Invitation to NRSC, NIC , NIRD for the workshop	27/06/16	04/07/16
33	National Workshop	26/07/16	26/07/16
34	STAGE 2: GIS MGNREGA Regional Resource Person (GMRRP) Training	11/07/16	29/07/16
35	Nomination of officials from SIRD for GMRRP	11/07/16	21/07/16
36	Nomination of MSE & GAS from GPDT	11/07/16	21/07/16
37	GMRRP Training at NIRD	28/07/16	29/07/16
38	GMRRP Training completion	29/07/16	29/07/16
39	Pilots	01/08/16	31/08/16
40	Pilots in 34 Districts	01/08/16	31/08/16
41	Completion of Pilots	31/08/16	31/08/16
42	Stage 3: GIS MGNREGA Block Champion Training for Wave I	11/07/16	05/08/16
43	Training calendar submission by SIRD for Wave I	11/07/16	21/07/16
44	Letter to States for nomination of GPDC from each block of GPD	22/07/16	22/07/16

-			
45	Nomination of GPDC by States	25/07/16	29/07/16
46	Training of GPDC, DGNO at SIRD	01/08/16	05/08/16
47	GPDC Training Completion	05/08/16	05/08/16
48	Stage 4: GIS MGNREGA Block Level Training for Wave I	08/08/16	31/08/16
49	GIS MGNREGA Block Level Training of Wave I completion	31/08/16	31/08/16
50	RollOut of Wave 1 in GPD 1 and GPD 2	01/09/16	30/09/16
51	Completion of Wave 1 rollout	30/09/16	30/09/16
52	Wave II	08/08/16	01/11/16
53	Stage 5: GIS MGNREGA Block Champion Training for Wave II	08/08/16	30/08/16
54	GIS MGNREGA Block Champion Training for Wave II completion	30/08/16	30/08/16
55	Stage 6: GIS MGNREGA Block Level training for Wave II	01/09/16	28/10/16
56	Rollout of Wave II	01/11/16	01/11/16
57	Phase II	01/09/16	01/12/16
58	Development of Citizen Centric Mobile Application	01/09/16	01/09/16
59	Interoperability framework	01/09/16	01/12/16
	•	•	

Rollout Waves for GIS implementation



Rollout Phases Summary

- 1. The rollout is spread into two Waves, i.e. Wave I and Wave II. Wave I are the selected Districts of the State which are geared and predisposed towards GIS implementation at the early stage. Hence these GIS Districts are called as GIS Pioneering Districts (GPD). A total of 100 Districts have been selected across all States as GPDs. These GPDs will be nominated by State Government based on the site readiness both in terms of resources, connectivity and manpower preparedness. No mobile hardware will be supplied to the District and States will have to manage locally. The preferable method is Bring your own device (BYOD) concept. However, the mobile device so used, should match the hardware specifications prescribed in this document.
- 2. These GPDs are further divided into Districts where Pilots will be conducted. These Pilot GPDs are called as GIS Pioneering Testing Site

District (GPTSD). Each of GPTSD will inturn choose one Gram Panchayat from their District which will become testing sites for the GIS Implementation. These Gram Panchayat will be called as GIS Pioneering Testing Site Gram Panchayats (GPTSG) and its corresponding block will be called as GIS Pioneering Testing Site Block (GPTSB). Thus there will be 34 GPTSDs with 34 Gram Panchayat Testing Sites.

- 3. The Wave I be launched in 100 GPDs (all Gram Panchayats) after successful completion of pilots in 34 testing sites. Wave I will thus include all Gram Panchayats one that is chosen as Testing sites (GPD 1) and also those chosen under GPD 2. This stage will mark the Project as '**GO-LIVE**'. The GIS Project will be inaugurated and launched on this day.
- 4. After successful implementation in Wave-I in each of the GPD, implementation of Wave- II will be done in all GPs of the remaining 561 districts as per the timelines prescribed by the Ministry.

S No	States / UTs	No Of District	No Of Panchayat	Pilot s	Wave I		Wave II	
•		S	S	GPD	GPD	GPD II	Total	
1	2	3	4	5	6	7	8	9
1	ANDHRA PRADESH	13	13084	1	1	1	2	11
2	ARUNACHAL PRADESH	20	1827	1	1	2	3	17
3	ASSAM	27	2644	1	1	2	3	24
4	BIHAR	38	8529	1	1	3	4	34
5	CHHATTISGARH	27	10971	1	1	2	3	24
6	GOA	2	190	1	1	1	2	0
7	GUJARAT	33	14330	1	1	4	5	28
8	HARYANA	21	6314	1	1	2	3	18
9	HIMACHAL PRADESH	12	3251	1	1	1	2	10
10	JAMMU AND KASHMIR	22	4206	1	1	2	3	19

State Wave Rollout Strategy

11	JHARKHAND	24	4422	1	1	2	3	21
12	KARNATAKA	30	6019	1	1	3	4	26
13	KERALA	14	941	1	1	2	3	11
14	MADHYA PRADESH	51	22827	1	1	4	5	46
15	MAHARASHTRA	34	28670	1	1	5	6	28
16	MANIPUR	9	3133	1	1	1	2	7
17	MEGHALAYA	11	6206	1	1	1	2	9
18	MIZORAM	8	876	1	1	1	2	6
19	NAGALAND	11	1200	1	1	1	2	9
20	ODISHA	30	6211	1	1	3	4	26
21	PUNJAB	22	13110	1	1	2	3	19
22	RAJASTHAN	33	9896	1	1	3	4	29
23	SIKKIM	4	176	1	1	1	2	2
24	TAMIL NADU	31	12524	1	1	3	4	27
25	TELANGANA	9	8831	1	1	1	2	7
26	TRIPURA	8	1178	1	1	1	2	6
27	UTTAR PRADESH	75	59177	1	1	6	7	68
28	UTTARAKHAND	13	7997	1	1	1	2	11
29	WEST BENGAL	20	3347	1	1	2	3	17
30	ANDAMAN AND NICOBAR	3	83	1	1	1	2	1
31	DADRA & NAGAR HAVELI	1	11	1	1	0	1	0
32	DAMAN & DIU	2	10	1	1	1	2	0
33	LAKSHADWEEP	1	10	1	1	0	1	0
34	PUDUCHERRY	2	10	1	1	1	2	0
			,		34	66	100	
	Total Count	661	262211	34				561

Roll out stages of training and capacity building

Training and capacity building are an integral part of the GIS implementation primarily because of the IT based dependence. Therefore, change management for creating and updating Assets through GIS based mobile application requires detailed training manual and handholding support. To this effect a complete training and capacity building plan has been prepared. Once the GIS Solution is developed, as per the MoU between MoRD and NRSC, NRSC will develop the detailed training manual for the usage of the mobile application, validation of the data and then usage of the web GIS portal. CGARD NIRD will be the apex organisation which has the capability of both GIS technology and operations, will coordinate and eventually execute the training to all the relevant functionaries. MoRD will provide necessary operational guidelines, funds and support to NIRD for effecting the complete training. The training program under GIS Implementation has been simplified and structured into 6 stages to ensure that all the functionaries given sufficient training are made aware about the operations of the software and its usage.

- Stage 1: National Workshop on GIS Implementation in MGNREGA: A one day National Level GIS Workshop will be held inviting all respective Principal Secretaries / Secretaries (in charge of MGNREGA), MGNREGA Commissioners, State GIS Nodal Officer (SGNO) and District Collectors, District GIS Nodal Officers (DGNO) of districts selected under Wave-I i.e GPD 1 and GPD 2. This workshop will orient all the State Government about the various facets of Assets creation and Geo-tagging. This will be jointly conducted by MoRD, NIRD and NRSC. The detailed operating Manual will also be released which will be prepared by NRSC.
- 2. Stage 2: GIS MGNREGA Regional Resource Person (GMRRP) Training: One day Training of Trainers programme will be organised by NIRD & NRSC for training the GIS MGNREGA Regional Resource Persons (GMRRP). These RRPs will be selected by SIRD. These RRP will inturn give training at the State Levels for MSE / GAS.

Secondly, as detailed in the Roll Out plan, before the GO-LIVE Stage,

the solution will be tested and Pilots conducted in the 34 Gram Panchayats of GPDs called as GIS Pioneering Testing Sites Gram Panchayats (GPTSG). Each of the GPTSG have a corresponding GIS Pioneering Testing Site Block (GPTSD). These MSE (GRS / Technical Assistants/ Others) and GAS (PO at Block level) functionaries from GPTSG and GPTSD are called as GIS Pioneering District Testers (GPDT). These GPDTs will also be trained in the same workshop at NIRD. They will be required to bring their own mobile phone under Bring Your Own Device (BYOD) plan during the training session organised at NIRD Hyderabad. NRSC will prepare a Training Manual for the users.

- 3. Stage 3: **GIS MGNREGA Block Champion Training for Wave I:** GPD 1 and GPD 2 will nominate one resource person from each of the Block who will be designated as GPDC (GIS Pioneering District Champions). GMRRP along with NRSC and GPDT will impart training to GPDC, DGSNO & SGNO at the regional level in the SIRDs as per the detailed plan attached with this document.
- 4. **Stage 4 GIS MGNREGA Block Level Training for Wave I:** GIS Pioneering District Champions (GPDC) will in-turn train all the MGNREGA Spatial Emulators (MSE) i.e. GRS/ Technical Assistants & GIS Asset Supervisor (GAS) i.e. PO at block level of their respective District either at the District or at the block level.
- 5. **Stage 5: GIS MGNREGA Block Champion Training for Wave II**: State GMRRP along with NRSC and GPDT will impart training to GPDC, DGSNO & SGNO at the regional level in the SIRDs as per the detailed plan attached with this document for all Districts covered under Wave II.
- **6. Stage 6: GIS MGNREGA Block Level training for Wave II:** The GPDCs of Wave II will inturn give training to all MSE and GAS for their respective block either at the block or district level.

Training Calendar

Stage	Name	Date	Organiser	Participants	Numbe	Durati
					r	on
Stage 1	National	26.07.201	MoRD	State Principal	34	1 Day
	Workshop on	6		Secretaries /		
	GIS			Secretaries		
	Implementati			MGNREGA		
	on in					-
	MGNREGA			Commissioner	34	
				MGNREGA		
				Wave I Districts	100	-
				SGNO	34	
				DGNO	100	
				NIRD and SIRD	50	
				NRSC	10	
				MORD	50	
				Subtotal	412	
Stage	GIS	28 & 29	CGARD	SIRD & State	35	1 Day
2	MGNREGA	July 2016	NIRD &	Nominations		
	Regional		NRSC			
	Resource			GPTSG MSE	34	
	Person			GPTSB GAS	34	
	(GMRRP)				4ر	
	Training			Sub Total	103	

Stage	GIS	1st	NRSC, RRP	District	Each	1 Day
3	MGNREGA	August	-	Champions	State	Per
_	Block	U		(One Per Block	will	Batch
	Champion	August	NIRD	of each District		
	Training for	-		of Wave I)	out the	
	Wave I			,	calend	
				DGNO	ar	
Stage	GIS	8th	GIS	MSE & GAS of	Each	1 Day
4	MGNREGA	August	Champion	Wave I	State	per
	Block Level	to 30	S		will	batch
	Training for	August			work	
	Wave I	2016			out the	
					calend	
Stage	GIS	8th	NRSC, RRP	Block	ar	
5	MGNREGA	August	& GPDT in	Champions		
	Block	to 30	11 SIRD &	(One Per Block		
	Champion	August	NIRD	of Each District		
	Training for	2016		of Wave II)		
	Wave II					
					- 1	
Stage	GIS	1st Sept		MSE & GAS of		1 Day
6	MGNREGA		Champion	Wave II	State	per
	Block Level	2016	S		will	batch
	training for				work	
	Wave II				out the	
					calend	
					ar	

Training Modules

The Training Module will have two components, one in which the Trainees are exposed to the Geospatial Technology Basic Concepts, Tools, Techniques, Processes/ Methodology, data capturing, integration of data, positional data through GPS/ Smartphone, asset geo-tagging, etc and in the use of Geographic Information System (GIS), Satellite Remote Sensing, Global Position System etc. The second aspect is rigorous hand holding in practical applications in Mobile Data Collection, Use of Mobile Data Capturing for Asset Geotagging and other applications related to the project. The training programme will include theory, hand holding and practical demonstration and usage of the Mobile for field data capturing.

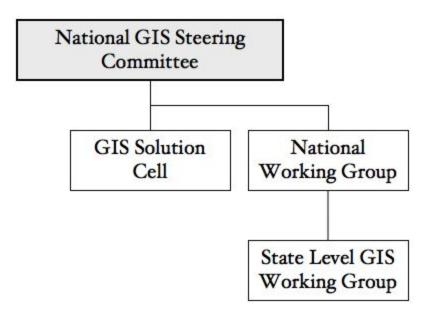
- Basics about GIS and GEO Tagging, handling geo information over web
- Asset Creation on NREGASoft
- Use of Bhuvan Mobile Application
- Use of Bhuvan Mahatma Gandhi NREGA geoportal
- Moderation/Validation of the uploaded photographs on Bhuvan platform
- Use of satellite images & handling geo information over web

Organisation & Team

The implementation of the GIS will be governed at the Central and the State level.

Central Level

The Programme Division Mahatma Gandhi NREGA will steer the complete implementation of the GIS Solution for Mahatma Gandhi NREGA. To ensure effective and timely rollout of the Mahatma Gandhi NREGA GIS Solution following monitoring mechanism will be set up:



Diagrammatic Representation of Governance Structure

- 1. **National Level Steering Committee**: Headed by Secretary Rural Development and co-chaired by Secretary Space. This committee will
 - a. Keep oversight of the project
 - b. Suggest and decide changes and mid-course corrections
 - c. Resolve mutual differences between various implementing agencies and stakeholders

This committee will meet one in every quarter or as per the requirements of the project. Program Division PMU will provide necessary secretarial support.

- 2. **GIS Solution Cell**: This will be headed by Joint Secretary MGNREGA. The committee members will consist of Deputy Director NRSC, STD NIC DoRD, and Director General NIRD. The committee will:
 - a. See the progress of the solution implementation
 - b. Review of the timelines and implementation issues
 - c. Resolve all the issues pertaining to development and deployment of the solution

This committee will meet on a fortnightly basis or as decided by the chairman. The Program Division PMU will provide necessary Secretarial Support.

- 3. **National Working Group**: This committee will be headed by Joint Secretary MGNREGA. The members will consist of Commissioner MGNREGA from each State, and State GIS Nodal Officers.
 - a. This committee will take stalk of the implementation at the State level
 - b. Feedback from the States requiring solution changes
 - c. Monitoring and directions to the state for implementation.

The committee will meet on a monthly basis over Video Conferencing or as decided by the Chairman of the Committee. Program Division PMU will provide necessary secretarial support.

4. **Monitoring of Implementation of GIS:** To execute the same, MoRD will augment the Section handing the GeoMGNREGA Project with requisite technical outsourced manpower who are specialised in GIS. A total of Senior Consultant with 10 re more years of experience in GIS will be the technical resource person and will be assisted by a GIS Project Executive with 3–5 years of offhand experience of GIS implementation in the Government Projects. These will be hired on the contractual basis.

As the implementation of the GIS Solution is of phenomenal scale but the timelines are very short, it entails coordinated activities among NRSC, ISRO, NIRD, NIC and State Governments. Therefore, appropriate manpower support for coordination and implementation is vital. In this regard, NIRD C-GARD was requested to examine the requirements. NIRD has submitted the proposal. Accordingly, CGARD, NIRD will augment GeoMGNREGA Project with Program Management Unit with 14 outsourced technical staff with varied specialised and program Management skills. Following will be the role of the PMU:

a. These initial work will be very vital in the faster rollout of the programme. Each of the GPD will then undergo roll out under Wave-I to be followed with Wave-II. PMU will ensure effective

monitoring of the implementation with strict adherence to timelines.

- b. Preparation of PERT and GANTT Chart for each of the District
- c. A team of 2 or 3 persons from PMU will be associated with group of states. (Six state groups can be formed i.e., Northern, Southern, Western, Eastern, Middle, North-East States).
- d. The Technical manpower at PMU would be used to verify the data uploaded from the field and coordinate with state level implementing agency in resolving any inaccuracies.
- e. **Software & Hardware Deployment:** Each of the executive will be entrusted with the job of:
 - i. Identification and documentation of GPD from each of the State
 - ii. Deployment and activation of mobile devices in the Gram Panchayats
 - iii. Deployment and initiation of mobile application up to the Gram Panchayat level.
 - iv. Installation of the Software in the Mobile devices
 - v. Troubleshooting of any problems in the installation, upgradation and maintenance.
 - vi. All operative issues relating to the Mobile hardware like anti-virus, Operating system upgrade, installation of third party applications will be handled by the PMU.
 - vii. All exception reports from the GP will be compiled and presented to the respective decision making authority.
 - viii. All training and orientation material will be managed and effectively distributed in a timely manner to each of the GPD.
 - ix. **Training & handholding Support:** PMU will organise periodic training on GIS application to the functionaries in centre and state governments. The support desk will be setup and manned by PMU resource persons.

State Level

State Level GIS Working Group: Each State will setup GIS Working Group headed by Principal Secretary / Secretary looking after Mahatma Gandhi NREGA as the chairman. The committee will:

- 1. Decide the rollout strategy
- 2. Conduct meeting with District Collectors/ DM DGNO and other officials of the State
- 3. Monitor the progress of the implementation
- 4. Resolve issues arising out in the field level.
- 5. Keep an oversight of the quality of the photographs.
- 6. Setup and review the asset creation, correct Geo-tagging issues and publishing details on the portal.
- 7. Submit the report to the Program Division MGNREGA of the proceedings of the meeting and provide details as and when required by the MoRD.
- 8. Review the training schedule and suggest improvement.

The committee will meet every month or as frequently as decided by the chairman. SGNO will provide the secretarial Support for the committee.

Following will be implementing agencies and their designations at the State Level:

- i. Level 1: There will be designated MGNREGA Spatial Enumerator (MSE) for each Gram Panchayat who will capture the asset photographs with GPS location of completed assets. The Gram Rozgar Sahayak (GRS)/ Technical Assistant (TA) will be designated by the respective State Government considering the local conditions and requirements. There can be multiple MSEs under one GP.
- ii. **Level 2**: State shall designate officers above GRS/ TA as GIS Asset Supervisor (GAS) who will validate and approve the asset photograph. The Programme Officer (PO) or any other concerned officer at the Block level will be designated by the respective State Government considering the local conditions and requirements.

- iii. **Training & Hand Holding**: Each of the GPDs will nominate one suitable person from each of the block to be trained as GPD Champions (GPDC) who will in-turn train all the GRS/ Technical Assistants working as MSE (MGNREGA Spatial Enumerators) and GAS (GIS Asset Supervisor). These GPDCs will be given training at the level of SIRD. As they are from the block level, not only they would be able to provide the training, but they will also provide handholding support, validation of GIS data & Asset photographs, user account management e.t.c.
- iv. **Coordination level 1**: State will designate District GIS Nodal Officer (DGNO) for each district. DGNO will be responsible for coordination of issues relating to the district.
- v. **Coordination Level 2**: Each State will immediately nominate State GIS Nodal Officer (SGNO) under Commissioner Mahatma Gandhi NREGA, who will be responsible for coordination and rollout. All issues pertaining to geo coordinates, assets mapping and photograph validation in a state will be rectified at this level.

Mobile Hardware

Based upon the experience of various State Governments during the implementation of GIS solution in their state the following minimum mobile device hardware specifications is suggested. These specifications should be subjected to the requirements of mobile application to be deployed to ensure matching of specification to that of requirement.

_	
CPU	1.3 GHz
OS	Android 4.4
Display	TFT capacitive touch screen 3.5"
Connectivity	GPRS, GPS and A-GPS, Wi-Fi
3G enabled	Yes
Rear Camera	5 MP
RAM	2 GB RAM
Internal memory	8 GB
External Storage compatibility	16 GB

SOP for Mobile Device

- A. There will be one mobile device on each Gram Panchayat to upload the data through the mobile software application.
- B. Only authorised person by the State Government can upload the data on the website.
- C. Central Government will provide one time grant for the purchase of the mobile device for the implementation of the GIS in MGNREGA.
- D. The device should be allotted to the Mobile Spatial Emulator (MSE) only. The device cannot be allotted or used by any other person.
- E. There will be specific instructions by the Central Government for installation / un-installation of mobile applications.
- F. The Mobile device Operating System should not be pirated/ jailbroken. Only applications available in the Mobile store can be installed on the device.
- G. The mobile should be maintained in good condition free of dust and moisture.
- H. As the device will be used for the official purpose for the Geo-tagging of the assets, it is imperative that proper security is maintained for the device and is not misused.
- I. If the device is stolen or broken, the same shall be reported immediately to the concerned DPC and should be replaced/ repaired at the expenses of the State Government. No further funds will be made available for the maintenance and damages by the Central Government.
- J. The State Government shall be responsible for maintaining an inventory of the procured devices as well as their maintenance in good condition.
- K. Each of the device so procured will be linked with the GIS Server, and therefore Central Government will be aware of the total procurement and deployment status of the mobile devices in a timely manner.

- L. However, in case where the State Government are already using Mobile phones for capturing GIS data for other schemes, the same can be used in the GIS tagging. (Provided that it meets the basic minimum hardware specifications).
- M. The cost of the SIM and data plan will have to be borne by the respective State Government.
- N. The maintenance cost of the mobile devices is not included in the Central Government allotment of fund for the procurement.

Acronyms & Definitions

Acronym	Full	Description
GIS	Geographic Information System	Database for spatial and non spatial data
MoRD	Ministry of Rural Development	A branch of the Government of India, is entrusted with the task of accelerating the socio-economic development of rural India
NRSC	National Remote Sensing Centre	Monitoring using satellite data, Spatial and thematic maps, part of Indian Space Research Organisation
CGARD	Centre for Geo-informatic Applications in Rural Development	Design and develop Geomatics Applications for Rural Development Sector and develop the skill and knowledge levels in Geomatics technology and tools among the development functionaries from the Government
NIRD	National Institute for Rural Development	Indian institute for research in rural development
ISRO	Indian Space Research Organisation	The space agency of the Indian government
GPD	GIS Pioneer Districts	First District where GIS will be implemented
GPDTS	GIS Pioneer District Testing Site	First Gram Panchayat selected within GPD for PILOT execution of GIS application
GPDT	GIS Pioneer District Tester	Gram Panchayats

		functionaries working MSE
		and GAS in GPDTS
GPDC	GIS Pioneer District Champion	Nominate by GPD, one resource person from each Block, he/she will in-turn train all the GRS/ Technical Assistants/ PO of their respective District
GPSTD	GIS Pioneer Testing Site District	
GPTSB	GIS Pioneering Testing Site Block	
GPTSG	GIS Pioneering Testing Site Gram Panchayat	
RRP	Regional Resource Persons	Selected by SIRD/NIRD, to be first trained in MGNREGA GIS under Training of Trainers(ToT) in Stage-2.
PMU	Programme Management Unit	PMU is a group to ensure effective implementation and monitoring
MSE	MGNREGA Spatial Emulator	At Gram Panchayat level, who will capture the asset photographs with GPS location
GAS	GIS Asset Supervisor	At Block level, who will validate and approve the asset photograph
DGNO	District GIS Nodal Officer	At District Level, coordinate and monitor the implementation
SGNO	State GIS Nodal Officer	At State Level, Coordinate and monitor the implementation

NREGASoft		MIS for MGNREGA	
NIC	National Informatics Centre		
SIRD	State Institute of Rural Development	Autonomous Institute under State Government for Training & Research in Rural Development	
GRS	Gram Rojgar Sevak	At Gram Panchayat level, official manages the MGNREGA work	
РО	Program Officer	At Block level, official manages the MGNREGA work.	
PERT	Program Evaluation Review Technique	To find the critical path for project management.	
GANTT	Horizontal chart bar chart to monitor the progress of program.		
ТА	Technical Assistant		
PILOT	GIS Implementation in small gro pioneer districts.	oup of people from selected	
WAVE -I	GIS Implementation in one dis comprising a total of 34 districts		
WAVE-II	GIS Implementation of all other	Districts after Wave-I	
PHASE-I	Rollout phase, development of B applications, and integrating wit		
PHASE-II	Rollout phase, Development of Citizen centric Mobile Application		
PHASE-III	Rollout phase, Publish e-Government Interoperability Frameworks to create single window-access to spatial / non spatial data for full integration		
Stage-1	Training for National Level GIS Orientation Workshop		
Stage-2	Training for Regional Resource I	Persons	

Stage-3	Training for GIS MGNREGA Block Champion Training for Wave I
stage-4	Training for GIS MGNREGA Block Level Training for Wave I
Stage-5	Training for GIS MGNREGA Block Champion Training for Wave II.
State-6	Training for GIS MGNREGA Block Level training for Wave II